Anna McLellan

To: Esther Bennett

Subject: RE: Eastern Bays Shared Path - follow-up actions to meeting of 9 November 2020

[BUD-LIVE.FID762079]

From: Esther Bennett < Esther. Bennett@buddlefindlay.com >

Sent: Wednesday, November 18, 2020 3:16 PM **To:** Anna McLellan Anna McLellan@gw.govt.nz

Cc: David Allen < David. Allen @buddlefindlay.com>; Simon Cager < Simon. Cager @huttcity.govt.nz>; Caroline Van

Halderen, <Caroline.VanHalderen@stantec.com>; Shannon Watson <shannon.watson@ghd.com>

Subject: RE: Eastern Bays Shared Path - follow-up actions to meeting of 9 November 2020 [BUD-LIVE.FID762079]

Hi Anna,

Further to the below email, I attached an updated set of maps. These are:

- 1. The map for a new oystercatcher protection area in Sorrento Bay, which is proposed in addition to the other three penguin and shorebird protection areas this has arisen out of a discussion we had with John Cockrem earlier in the week and this will be incorporated into condition EM.1B and the other conditions as needed
- 2. The three maps for the penguin and shorebird protection areas in Whiorau Reserve, North of Bishops Park and HW Shortt Park these are the same as the ones provided on Friday, I only attach them again for ease of reference
- 3. An updated protection area overview, which shows the four protection areas; and
- 4. The map for the oystercatcher managed works zone in Sorrento Bay, which relates to proposed condition EM1C(c) below.

We also understand John and Roger have arranged to meet at the Project area in the next few weeks to walk the coastline and view the area.

Please let me know if you have any questions.

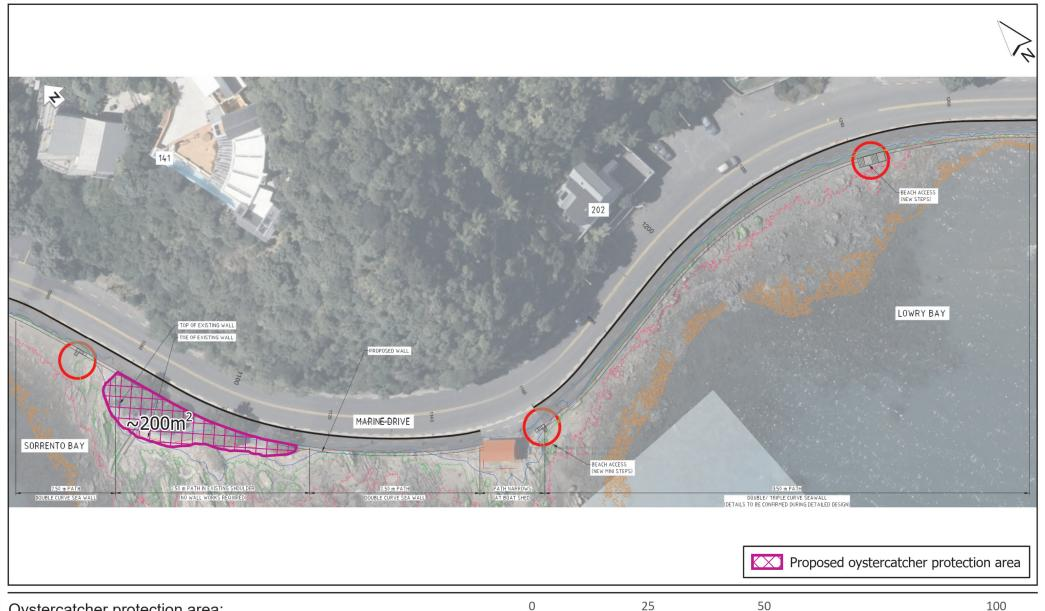
Ngā mihi

Esther

ESTHER BENNETT | SENIOR ASSOCIATE | BUDDLE FINDLAY

CLIENT CHOICE AWARDS	
2020 WINNER	beaton ess
Winners for the secon	nd vear running

Buddle Findlay produces a range of topical legal updates. If you would like to subscribe please click here



Oystercatcher protection area: Sorrento Bay

Project: Eastern Bays Shared Path

Map displayed in NZGD 2000 New Zealand Transverse Mercator coordinate system.

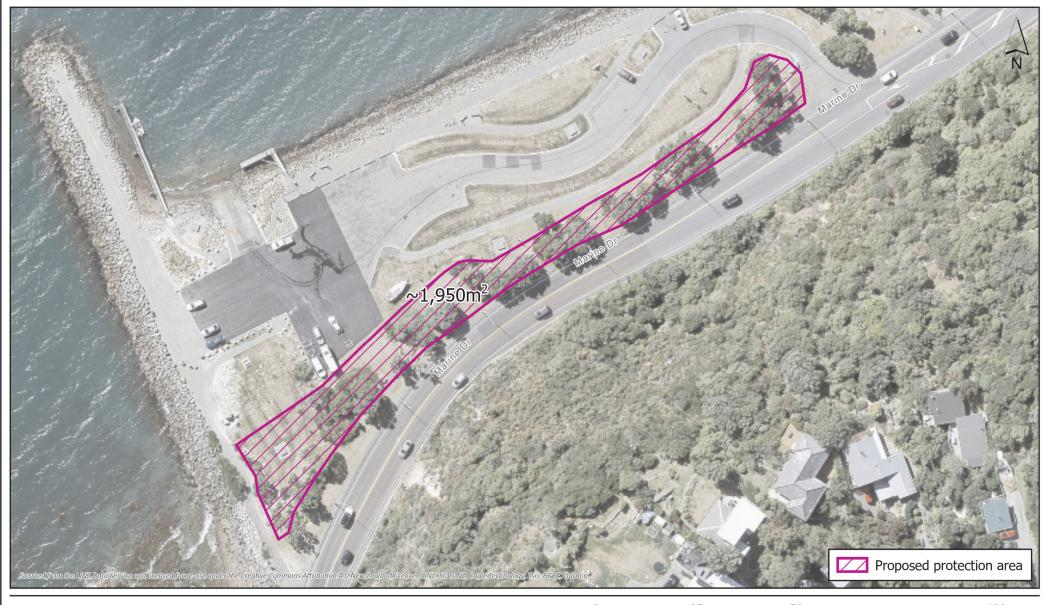
This document has been prepared based on information provided by others as cited in the data sources. Stantec has not verified the accuracy and/or completeness of this information and shall not be responsible for any errors or

omissions which may be incorporated herein as a result. Stantec assumes no responsibility for data supplied in electronic format, and the recipient accepts full responsibility for verifying the accuracy and completeness of the data.

25 50 100 Metre







Penguin and shorebird protection area: Whiorau Reserve

Project: Eastern Bays Shared Path

Map displayed in NZGD 2000 New Zealand Transverse Mercator coordinate system.

This document has been prepared based on information provided by others as cited in the data sources. Stantec has not verified the accuracy and/or completeness of this information and shall not be responsible for any errors or omissions which may be incorporated herein as a result. Stantec assumes no responsibility for data supplied in electronic format, and the recipient accepts full responsibility for verifying the accuracy and completeness of the data.

0 25 50 100 Metre







Penguin and shorebird protection area: North of Bishops Park

100

200

Project: Eastern Bays Shared Path

Map displayed in NZGD 2000 New Zealand Transverse Mercator coordinate system.

This document has been prepared based on information provided by others as cited in the data sources. Stantec has not verified the accuracy and/or completeness of this information and shall not be responsible for any errors or omissions which may be incorporated herein as a result. Stantec assumes no responsibility for data supplied in electronic format, and the recipient accepts full responsibility for verifying the accuracy and completeness of the data.







Penguin and shorebird protection area: HW Shortt Park

Project: Eastern Bays Shared Path

Map displayed in NZGD 2000 New Zealand Transverse Mercator coordinate system.

This document has been prepared based on information provided by others as cited in the data sources. Stantec has not verified the accuracy and/or completeness of this information and shall not be responsible for any errors or

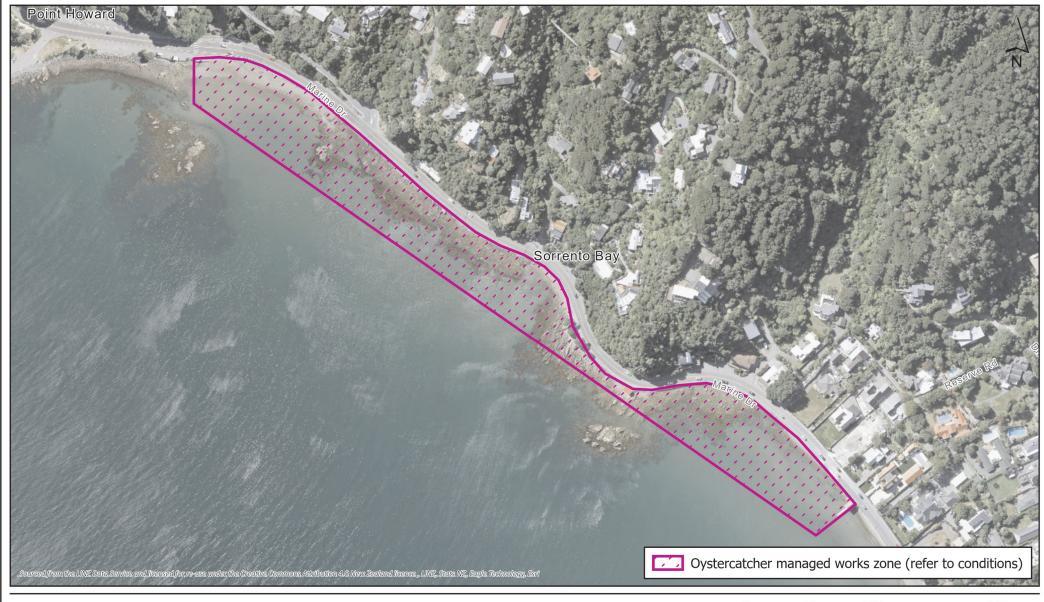
omissions which may be incorporated herein as a result. Stantec assumes no responsibility for data supplied in electronic format, and the recipient accepts full responsibility for verifying the accuracy and completeness of the data.

0 50 100 200









Oystercatcher managed works zone

Project: Eastern Bays Shared Path

0 50 100 200 Metres





Map displayed in NZGD 2000 New Zealand Transverse Mercator coordinate system.

This document has been prepared based on information provided by others as cited in the data sources. Stantec has not verified the accuracy and/or completeness of this information and shall not be responsible for any errors or omissions which may be incorporated herein as a result. Stantec assumes no responsibility for data supplied in electronic format, and the recipient accepts full responsibility for verifying the accuracy and completeness of the data.